

STATEMENT OF CORPORATE INTENT 2013-2016

Mai i te rangi, ki te nuku o te whenua, ka puta te ira tangata i te po, i te whaiao, i te ao mārama. Ko Te Pū Ao mātou.

From the sky and the land came people, from the night, to the old world, to the world of light. We are GNS Science.

Statement of Corporate Intent 2013-2016

Abbrev	/iationsiii
1	Introduction 1
2	Core purpose
3	Values and operating principles
4	Relationship of work to the Government's priority areas
5	Key stakeholders 5
6	National facilities5
7	Strategic issues 6
8	Outcome A: Economic benefits from geological resources
9	Outcome B: Sustainable management of groundwater14
10	Outcome C: Value from isotopes and ion-beam technology16
11	Outcomes D and E: Hazards and geotechnical engineering19
12	Outcome F: Understanding geology and past climates24
13	Additional outcomes: Outreach and education28
14	Science performance descriptors (metrics and narratives)29
15	Financial performance indicators and targets
16	Information to be reported31
17	Commercial value, dividend policy, and compensation32
18	Accounting, investment, procurement of services, and other business policies33
19	International agreements
20	Signatures

Abbreviations

ACC	Accident Compensation Corporation
CRI	Crown Research Institute (any of the companies established in 1992 to replace DSIR)
DoC	Department of Conservation
DSIR	Department of Scientific and Industrial Research (disestablished in 1992)
EECA	Energy Efficiency and Conservation Authority
EEZ	Exclusive Economic Zone
EQC	Earthquake Commission
ERMA	Environmental Risk Management Authority
ESR	Institute of Environmental Science and Research
IAEA	International Atomic Energy Agency
ICDP	International Continental Scientific Drilling Program
IODP	Integrated Ocean Drilling Program
IPCC	Intergovernmental Panel on Climate Change
LINZ	Land Information New Zealand
MCDEM	Ministry of Civil Defence and Emergency Management
MBIE	Ministry of Business, Innovation and Employment
MFAT	Ministry of Foreign Affairs and Trade
MfE	Ministry for the Environment
MoE	Ministry of Education
MoH	Ministry of Health
МоТ	Ministry of Transport
MPI	Ministry for Primary Industries
NZP&M	New Zealand Petroleum and Minerals (a division of MBIE)
NZTA	New Zealand Transport Agency
OECD	Organisation for Economic Co-operation and Development

1 Introduction

1.1 Legal framework

This Statement of Corporate Intent is prepared by the Board of Directors of the Institute of Geological and Nuclear Sciences Limited (GNS Science) pursuant to section 16 of the Crown Research Institutes Act 1992 (CRI Act). It describes our plans for the coming three years, states how we will measure our performance, and specifies how we will use the Direct Crown Funding¹ that forms part of the total revenue we need to fulfil our core purpose (Section 2).

In 2013-2014 Direct Crown Funding is expected to provide 35% of our total revenue, with the remainder coming from contestable research contracts (18%) and technology transfer² (47%) to a wide range of government agency, local body and private-sector users.

We trace our history back to 1865 as the *New Zealand Geological Survey*. This entity merged with the DSIR's *Geophysics Division* and *Institute of Nuclear Sciences*, as well as parts of *Physics and Engineering Laboratory* and *Chemistry Division*, and was incorporated as a limited liability company on 1 July 1992. We operate primarily under the Crown Research Institutes Act 1992, the Companies Act 1993, and the Crown Entities Act 2004. Shares in the Company are held on behalf of the Crown by the Minister of Science and Innovation and the Minister of Finance.

1.2 Our rationale

Planet Earth is a mass of 6 billion trillion tonnes, held together by gravity and heated internally by radioactivity and externally by solar radiation. Gravity and heat drive plate tectonics and the processes that generate and store the energy, minerals, and water that underpin wealth and life, and create the fertile regions that sustain our industries and people. Plate tectonics also create the volcanoes, earthquakes, tsunami, floods and landslides that threaten the industries and people that they sustain.

We are the research institute that meets New Zealand's need to discover and understand these earth processes and materials. We facilitate the application of this research in accord with the CRI Act, through technology and information transfer, product development, and consultancy services that create wealth, protect the environment, and improve the safety of people. With our predecessors, we have been fulfilling this role for almost 150 years.

In addition to undertaking scientific research, and applying it for the benefit of New Zealand, we are stewards for the following national facilities (Section 6) that have many users:

- GeoNet, the national network for monitoring geological hazards
- Natural Hazards Research Platform
- National Isotope Centre
- National Groundwater Monitoring Programme and database
- National Paleontology, Petrology and Minerals collections and databases
- National Geological and Geophysical Maps and databases.

¹ Direct Crown Funding is the funding provided to the Company under the Core Funding Agreement, dated 27 June 2011, between the Company and the Minister of Science and Innovation

² The term "technology transfer" refers to the transfer of information to our public and private-sector stakeholders, through consultancy, product commercialisation, access to data, and education

2 Core purpose

2.1 Purpose

Our purpose is to undertake research that drives innovation and economic growth in New Zealand's geologically-based energy and minerals industries, that develops industrial and environmental applications of nuclear science, that increases New Zealand's resilience to natural hazards, and that enhances understanding of geological and earth-system processes³.

2.2 Outcomes

We will fulfil our purpose through the provision of research and transfer of technology and knowledge in partnership with key stakeholders, including industry, government and iwi/Māori, to:

- A. increase resource security and economic benefit from the development and diversification of New Zealand's oil, gas, geothermal energy and mineral industries
- B. improve the sustainable management of and increase economic returns from groundwater resources
- C. create value for New Zealand industry through the use of isotope and ion beam technologies
- D. increase New Zealand's resilience to natural hazards and reduce risk from earthquakes, volcanoes, landslides and tsunamis
- E. enhance the geotechnical engineering that underpins New Zealand's transport and energy infrastructure
- F. increase understanding of the geology and past climates of New Zealand, the Ross Dependency and Antarctica.

2.3 Scope of operation

To achieve these outcomes, we are the lead CRI in the following areas:

- geothermal energy, oil, gas, and gas hydrates (including carbon sequestration)
- mineral and geo-microbiological resources
- groundwater processes and quality
- application of nuclear and isotope science and ion beam technology
- geological hazards, risk mitigation and societal impacts of natural hazards
- earth-system processes and landscape evolution
- the geological component of global environmental processes and climate change.

We will work with other research providers and end-users to contribute to the development of the following areas:

- ocean-floor exploration
- freshwater management
- high-value manufacturing
- hazards management
- climate-change adaptation and mitigation
- Antarctica.

³ This statement was approved by Cabinet in 2010

3 Values and operating principles

In fulfilling our national role, we espouse the values of:

- excellence of scientific enquiry and innovation
- formation of the best teams through global recruitment and collaboration
- gaining benefit for New Zealand through applications of our science
- placing priority on the health and safety of our staff and of visitors to our sites
- financial discipline to provide for future capital needs and ensure our on-going viability.

We operate in accordance with the principles stated in the CRI Act and in our Statement of Core Purpose. In particular:

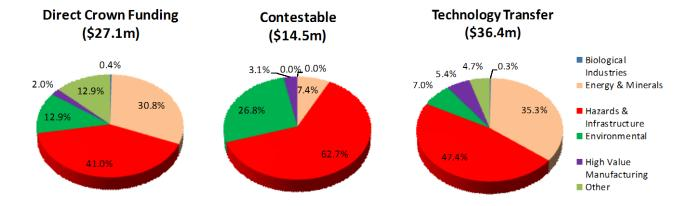
- our long-term relationships with Crown and private sector stakeholders show that our research benefits New Zealand
- we continue to maintain strong, long-term partnerships with Crown and other key stakeholders, including industry, government and iwi/Māori; we work with them to set research priorities that are well linked to their needs; revenue from technology transfer to key New Zealand stakeholders shows quantitatively the level at which we promote and facilitate the application of the results of our research and technological developments
- our environmental research, geohazards public advisory system, support of graduate students, provision of free scientific information on our web-site and in popular publications, and our schools and museum outreach programmes, show that we exhibit a sense of social responsibility
- the proportions of our effort in technology transfer and in more fundamental research show that we continue to maintain a balance of activities that both provides for the nearterm requirements of our sectors and demonstrates vision for their longer-term benefit
- we continue our collaborative relationships with other CRIs, universities and other research institutions (within New Zealand and internationally) to form the best teams
- we provide advice on matters of our expertise to the Crown, in both responsive and proactive ways, especially to MCDEM, MBIE, MFAT, MfE and MPI, as well as directly to our shareholding Ministers
- we continue to be available for representing New Zealand's interests on behalf of the Crown through contributions to science diplomacy and international scientific issues, and participation on committees and other bodies as required
- we use scientific and user advisory panels to help ensure the quality and relevance of our research plans; these have been extended from advice at research programme level to advice at Senior Management and Board level.

4 Relationship of work to the Government's priority areas

The partitioning of our work across the Government's priority research outcome areas, as represented by projected revenue streams, is given in Table 1 and the following charts.

Government Priority Research Outcome Areas	Cre Fun	rect own iding \$k)	Contestable MBIE & Marsden (\$k)	Technology Transfer (\$k)	Total (\$k)	Statement of Core Purpose Areas
Biological Industries		95	0	100	195	С
Primary	0					
High value food	95					
Energy & Minerals		8,363	1,078	12,825	22,266	А
Energy Resources	3,000					
Sustainable Energy	3,345					
Mineral Resources	2,018					
Hazards & Infrastructure		11,122	9,110	17,230	37,462	D,E
Hazards & Infrastructure	10,042					
Urban Development	1,080					
Environmental		3,502	3,900	2,545	9,947	B,C,F
Antarctica	788					
Climate & Atmosphere	1,922					
Land & Freshwater	414					
Terrestrial Ecosystems	378					
High Value Manufacturing		548	450	1,970	2,968	С
Novel Materials	548					
Other		3,485	0	1,705	5,190	A,B,D,E,F
Collections & Infrastructure	2,505					
Capability	980					
TOTALS		27,115	14,538	36,375	78,028	

Table 1: Projected revenue in each of the Government's priority research areas



5 Key stakeholders

Our key stakeholders are:

- Crown shareholders Minister of Science and Innovation and the Minister of Finance
- other Ministers, through their Ministries and Departments, specifically:
 - o Minister for Canterbury Earthquake Recovery (CERA)
 - Minister for Economic Development (MBIE) and Minister for Tertiary Education, Skills and Employment (Universities)
 - Minister of Foreign Affairs (MFAT, NZAID)
 - Minister for Climate Change Issues (MfE)
 - o Minister for the Environment (MfE)
 - Minister of Conservation (DoC)
 - o Minister of Energy and Resources (MBIE New Zealand Petroleum & Minerals)
 - Minister of Civil Defence (MCDEM)
 - Minister for Building and Construction (MBIE) and Minister for Land Information (LINZ)
- public-good research funding agencies (MBIE, RSNZ, EQC, Callaghan Innovation)
- commercial clients and other research users in New Zealand and overseas
- the New Zealand public including iwi/Māori
- New Zealand and overseas collaborators (universities, CRIs, Callaghan Innovation)
- employees.

Our stakeholder strategy involves continual engagement, as key staff members interact with stakeholders throughout the year. This builds these relationships and embeds stakeholder needs within our internal culture and thinking. Consideration of the needs of New Zealand as a whole, and of these stakeholder groups, underpins the activities outlined in this document.

6 National facilities

We have stewardship for the following national facilities. These underpin our achievement of our core purpose and support many other research and technical users:

- GeoNet, the national network for monitoring earthquakes, volcanoes, tsunami, landslides, and tectonic deformation, that provides timely advice on these events to government agencies and to the public
- the Natural Hazards Research Platform, to coordinate the related research programmes of its members: GNS Science, NIWA, University of Canterbury, Massey University, Opus International Consultants and The University of Auckland
- the National Isotope Centre, the country's only accelerator mass spectroscopy and ionbeam technology facility that, with its associated laboratories, supports environmental, climate, and materials research
- the National Groundwater Monitoring Programme and Database that provides the national view on groundwater quality, links the quality with anthropogenic influence, and develops best-practice methods for sampling, monitoring, and data interpretation
- the National Paleontology, Petrology and Minerals Collections that underpin New Zealand's earth science research, resource development, and hazard assessment
- the National Geological and Geophysical Maps and Databases that underpin New Zealand's earth science research, resource development, and hazard assessment.

7 Strategic issues

We take into account the following issues in planning the delivery, as described in the following Sections 8-13, of the outcomes expressed in our Statement of Core Purpose.

7.1 Governance of Direct Crown Funding in conjunction with MBIE contracts

A key strategic issue is the exercise of our responsibility for allocating our Crown-derived revenue. We expect Direct Crown Funding (35%) and MBIE/Marsden research contracts (18%) to provide 53% of our revenue. The agreement with the Minister of Science and Innovation provides the former, but the latter depends on success in a contestable system. We will exercise our responsibility for the use of Crown funding by aligning its use, internally and for collaborations, with our Statement of Core Purpose.

In making decisions, we will take into account the global state of scientific knowledge in each area and consider the specific advice we receive from external advisory panels. The Board will approve research programmes that utilise Direct Crown Funding, and management will report quarterly to the Board on progress. We will also make best efforts to satisfy MBIE and Marsden Fund requirements to enhance likelihood of winning contestable contracts. In all cases, we will recognise the internal and external availability of human and capital resources, and use appropriate project management and financial monitoring systems.

7.2 Technology transfer

We expect the remaining 47% of our revenue to come from technology transfer to a range of government and private-sector commercial clients, some of whom are overseas. A key issue is ensuring our research continues to be applied mainly for the benefit of New Zealand.

We will actively market our consultancy services and commercialise our product developments. We will collaborate with Callaghan Innovation and other agents when appropriate, and leverage our intellectual property into new products and services. We will also engage in international work that benefits New Zealand through acquisition of new knowledge from overseas, through use of science as a tool of international image-building and diplomacy in concert with MFAT, and through earning of overseas revenue that allows us to maintain key national capabilities when nationally-earned revenue is insufficient. In all cases, we will ensure that there is a sound business case (resources, technical risk, commercial risk, market options) for new relationships, including appropriate protection of intellectual property and an exit strategy for any joint ventures we enter. We will consider the likely long-term outcomes for New Zealand and the returns for the Company.

Further information on our technology transfer to specific end-users is provided under each outcome area in Sections 8-13.

7.3 Research, product development and consultancy cultures

A key strategic issue is the maintenance of strong research and innovation cultures that underlie the need to "drive innovation and economic growth" as specified in our Statement of Core Purpose. We will maintain these cultures by balancing research and technology transfer work at team and individual level through clear alignment of individuals' tasks with the research, commercial and public service components of their job descriptions. We will seek technology transfer opportunities that have a high research content in order to avoid activities with poor connections to pure or applied science, or that are in direct competition with consultancies that use relatively standard methods.

7.4 Relationships with Crown agencies

A key strategic issue is the enhancement of our relationships with Crown agencies as research users and clients so that they can better influence our research, and so that their procurement rules do not restrict the continuity of our work for them, while recognising that our full costs need to be met. The *CRI Taskforce Report* (*Recommendation 10*) stressed the need for on-going purchase of scientific services by Crown agencies so that essential CRI capabilities can be maintained. We will enhance our relationships with Crown agencies by improving our engagement with those key end-users in order to support implementation of *Recommendation 10*. We will also engage whole-heartedly in the upcoming National Science Challenges.

7.5 Capacity in the resources sector

A key strategic issue is the enhancement of our capacity in oil and gas research in order to meet the diverse needs of the Crown and industry. This includes strengthening our capacity to undertake the research required to assess New Zealand's gas-hydrate resources. Our stakeholder consultations highlight these diverse demands for our services. The situation is exacerbated by two factors: our difficulty in matching high industry salaries; and the need for more marine survey data to support moving attention to the frontier basins.

7.6 Productivity, efficiency, and commercial position

A key strategic issue is the enhancement of our productivity and efficiency to deliver better scientific outcomes and to improve our commercial position. We need to work more innovatively, without compromising delivery of outcomes, by optimising our use of staff time, equipment, information systems, and intellectual property resources. We will enhance our productivity and efficiency by endeavouring to focus scientists' time commitments around a smaller number of major projects so as to reduce inefficiencies related to time fragmentation, and investing in the improvement of internal processes and systems for project management, reporting, and records management.

7.7 Iwi/Māori related projects

A key strategic issue is the enhancement of our relationships with iwi/Maori in order to undertake research that is aligned with their aspirations and that delivers on the intent of Vision Mātauranga. The *Crown-Māori Economic Growth Partnership Action Plan 2012-2017* provides guidance on how we can achieve this (especially *Goal 5: Active discussions around the development of natural resources*).

We already have many relationships with a variety of iwi groups at an operational level, with Vision Matauranga outcomes embedded within a number of our research programmes (e.g geothermal, carbon capture and storage, and the Natural Hazards Research Platform). We will enhance these relationships by moving to a partnership model of engaging with iwi in our setting of priorities and planning, beginning with geothermal science and hydrogeology.

We will also explore the contributions that traditional Māori knowledge (Mātauranga Māori) may make to our research programmes, and that our awareness of this knowledge may make to our understanding of iwi/Māori values.

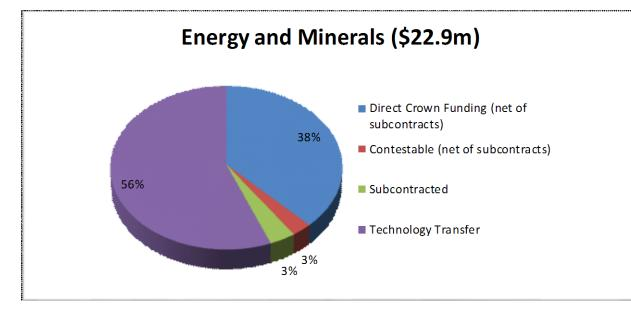
These considerations underlie the discussion, in the following Sections 8-13, of the outcomes required by our Statement of Core Purpose, and for which the near, medium and long-term goals and impacts are summarised in the following fold-out chart.

Strategy on a page: Goals of research and technology transfer

Science areas	Themes	Near-term goals (1-2 yrs)	Mid-term goals (3-6 yrs)	Long-term goals (7-10 yrs)	SCP outcomes
Oil and gas	Petroleum systems	Quantified critical parameters that control petroleum formation, migration, and confinement, calibrated with industry data and known resources in Taranaki	Key petroleum systems parameters evaluated in basins outside Taranaki to reduce subsurface geological risk in searching for oil and gas	Establishment of a more substantial basis for quantifying and predicting petroleum resources in NZ Quantification of geological factors affecting reservoir performance and flow deliverability	Resource security and economic benefit from oil, gas, geothermal and mineral resources
	Frontier provinces	Advanced understanding of the geological framework and prospectivity in the Northland, Reinga, East Coast, Pegasus, Canterbury and Great South basins	Advanced understanding of the geological framework and petroleum prospectivity in the inner Bounty, Solander, Challenger, New Caledonia basins	Advanced understanding of the geological framework and petroleum prospectivity in the Northeast Slope, Campbell, Pukaki, Monawai, outer Bounty basins	
	Emerging energy technologies	Environmental and production parameters established for east coast (NI) gas-hydrate reservoirs Provision of expert advice to government on CO2 storage in sedimentary basins	Identification and ranking of gas-hydrate exploration targets leading to scientific drilling of the resource Feasibility assessed for CO2 storage in NZ sedimentary basins	Sufficient understanding of the gas hydrate resource for commercial extraction to begin	
Geothermal	Resource characterisation	Enhanced understanding of the physical and chemical nature of fluids and flow pathways below existing drilling depths Experimental determination of simulated chemical changes at deep crustal temperatures and pressures	Characterisation of the regime between currently drilled depths and the transition to ductile behaviour New knowledge and methods enhancing drilling efficiency and well performance Drilling a 4km well with industry and the International	Comprehensive definition of Taupo Volcanic Zone geothermal systems to guide exploration by New Zealand companies Development of a 3D picture of conductivity structure down to the brittle-ductile transition	
	Physical & biological surface effects	A GIS-based geothermal database of geological, physical, chemical and microbiological descriptors Promotion of the understanding and application of low temperature geothermal resources Better knowledge of how subsidence affects surface features and ecosystems, and reinjection mitigation	Continental Scientific Drilling Program (ICDP) Microbial extremophile cultures available for industrial biotechnologies Improved understanding of geothermal fluid reinjection leading to reduced environmental impacts	Provision of a web-enabled GIS database of TVZ geothermal features incorporating geochemistry, geophysics, and microbial diversity, and expanded to include offshore EEZ and NZ territories in Antarctica Enhanced knowledge of low temperature geothermal resources	
	Sustainable development	Assessment of productivity and sustainable development of geothermal resources in NZ	Incorporation of new knowledge and techniques to better control corrosion and scaling problems Modelling impacts of sub-surface heat flow on ground source heat pump systems	Assessment of opportunities for developing deep geothermal resources Development of long-term geothermal utilisation strategies	
Minerals	Onshore prospectivity	Provision of newly interpreted geochemical, aeromagnetic and radiometric information to government and industry	Production of regional mineral assessments for NZ Enhanced knowledge of prospectivity in NZ from Australian counterpart geological formations	Comprehensive assessment of New Zealand's onshore mineral potential and prospectivity	
	Submarine exploration	Provision of new geophysical and geochemical offshore information to government and industry Determination of the georesource potential of one Taupo Volcanic Zone lake	Increased knowledge of mineral potential of the Kermadec arc, especially massive sulphide deposits Determination of the georesource potential of three other Taupo Volcanic Zone lakes	Increased understanding of seafloor massive sulphide deposition and better models for exploration	
	Exploration pathfinders	Improved access to mineral resource data by explorers, government agencies and the public	Generation of high-resolution geochemical maps and models for enhanced mineral exploration	New methods established to process zeolites for industrial use	
Groundwater		Delivery of national groundwater data to end users New technique(s) to quantify reach-scale ground and surface water exchange fluxes in space and time	Coupled groundwater-surface water model calibrated for at least one NZ catchment using field data Implementation of improved mechanisms allowing	Development and wider application of innovative techniques to map, characterise and model aquifer systems in space and time	Improved management and increased economic return from groundwater
Isotope and ion- beam technology	Air particulate pollution	Identification of the sources of air particulate matter pollution in New Zealand urban areas (Auckland, Wellington, Nelson, Christchurch)	users to access and transfer groundwater data Analyses of air particulate matter composition and particle number and size distributions to identify air pollution sources, infer potential health risks and assess the impact of aerosols on climate change	Establishment of a national air particulate matter speciation network and source-fingerprint database of air pollution sources underpinning policy implementation	Economic value created for industry through the use of isotope and ion- beam technologies.
	New materials	Development, with industry, of a magnetic field sensor using ion-beam implantation technology	Recognition as an established provider of ion-beam technology for high-value industrial sensors	Applications of ion beam technology for heavy metal manufacturing, biotechnology, and electrical storage	
Geohazards	Hazard monitoring	Improved speed and quality of earthquake location and provision of more detailed derivative information with a particular focus in the mid-upper South Island	Updated technology and enhanced operations of the GeoNet facility	Capability improvements, including borehole sensors, enhanced local tsunami warning, and provision of high-precision geospatial information	Increased resilience to natural hazards and reduced risk from earthquakes, volcanoes,
	Geological hazards	Better understanding of volcanoes, earthquakes, landslides and tsunami, with a focus on Canterbury seismicity and Tongariro and White Island eruptions	Consistent probabilistic estimates of earthquake, volcano, landslide and tsunami occurrence, providing the hazard component of the risk equation	Establishment of internationally tested time-varying hazard assessment methods for earthquakes, volcanoes, landslides and tsunami	landslides and tsunamis
	Risk and society	Availability of enhanced asset data leading to wider uptake of the Riskscape tool by local authorities Continued support of Christchurch recovery through social science on psychosocial recovery, community resilience, public policy and land-use planning Domestic constituency and trusted partnerships to support international opportunities for NZ companies in natural hazards risk management	Enhanced Riskscape tool demonstrating vulnerability of different infrastructure in different parts of NZ Identification of success factors so that individuals and organisations are motivated and able to prepare, respond, and recover from natural hazard events NZ companies undertaking international activities in SW Pacific and SE Asia in disaster risk management and engineering mitigation	Social science research that leads to engaged communities and better understanding of cultural and economic needs for disaster management systems Our NZ partnership recognised internationally as a provider of disaster risk management and engineering mitigation expertise	
Geotechnical engineering	Resilient buildings and infrastructure	Assessment of responses of engineered structures to different ground conditions, based upon Canterbury earthquake data	Knowledge from Canterbury earthquake research, especially with respect to shaking and liquefaction, applied effectively to other parts of the country	Use of an all-hazards approach to assessing risk to buildings and other infrastructure in major cities and the identification of priority mitigation options	Enhanced geotechnical engineering
Geology and past climates	Isotope biogeoscience	Enhanced understanding of soil carbon dynamics and fossil fuel CO2 emission inventories Capability for <i>in-situ</i> 10Be dating of exposures and erosion, with Victoria University of Wellington	Initial maps of isotope distributions to identify sources of food and fibre, and monitor global-change Methods to manage the carbon cycle within the emission trading scheme Establishment of compound specific applications for both stable isotopes and radiocarbon dating	Development of significant new cosmogenic nuclide techniques for surface dating and erosion research relevant to multiple disciplines and outcomes Development of additional isotope techniques to track the sources and fate of carbon and nutrients in our region's biosphere and geosphere	Enhanced scientific understanding of geology and past climates
	Paleoclimate	Enhanced interpretation of sedimentary records and ice cores for climate reconstruction and testing of climate models Contribution to the Intergovernmental Panel on Climate Change (IPCC) 5 th Assessment Report	Long-term membership of IODP and ICDP secured through government and research sector funding, and continued leadership of DrillNZ Analyses of ice and sediment records from Antarctica to SW Pacific to establish roles of polar and tropical forcing on climate during periods of global warmth	Continued participation in ANDRILL, IODP and ICDP, and leadership of DrillNZ Drilling to determine pole-equator connections and test climate models for times of past global warmth Participation in international and local forums to raise awareness of regional impacts of global warming	
	Biostratigraphy	Refined age control of geological intervals relevant to petroleum exploration	Development of the Fossil Record File and databases as repositories on the biological and environmental history of the SW Pacific	Full integration of NZ and International Geological Timescales for the last 80 million years	
	Regional geology	Digital delivery of the QMAP seamless geological map as a GIS dataset Geological datasets and 3D models completed for the Christchurch urban area Enhanced PETLAB National Rock and Geoanalytical Database	Synthesis of NZ's crustal basement petrology, structure and origin Regional Geological Map Archive and Data File archived with scanned images available online Geological maps of key urban and resource areas published	Adoption of international standards for digital geoscience datasets Detailed geological datasets, including 3D models, available for NZ's urban and prospective geological resource areas Further regional airborne geophysics and national geochemical surveys integrated with geological map and regional geological data	
	Tectonics, structure and landscape evolution	Improved understanding of crustal motion, and its application to hazard and resource assessment	Improved national surveying datum, and precise monitoring of true sea-level change Acquisition of data to prepare for deep drilling Documentation of historical landscape response to earthquakes and volcanism	Participation in ICDP and IODP expeditions, with drilling completed on the Alpine Fault and Hikurangi subduction interface	
All science areas	Public knowledge of research results	Enhanced material to support science teachers, and popular books and videos for the public Staff talks to public and private organisations	Enhanced material to support science teachers, and popular books and videos for the public Funding grants for outreach from external agencies	Enhanced material to support science teachers, and popular books and videos for the public NZ geoscience information on mobile devices	Better informed public, tertiary education sector, and Parliament
				0	

8 Outcome A: Economic benefits from geological resources

Outcome A: to increase resource security and economic benefit from the development and diversification of New Zealand's oil, gas, geothermal and mineral resources



Currently developed energy sources for electricity and transportation fuel cannot meet the country's future needs because of dry-year limitations on hydro-generation, and declining oil and gas reserves. Government policy is focused on the need for New Zealand to benefit from its geological endowments of energy and mineral resources (*New Zealand Energy Strategy*, 2011). Our energy research is in the areas of hydrocarbons and geothermal energy.

Increased geothermal energy production is also consistent with longer-term societal preferences for renewable and low green-house gas emitting energy sources. The geothermal environment also nurtures enzymes that can contribute to developing biofuels. We also undertake research on geo-sequestration of carbon dioxide to mitigate the atmospheric effects of fossil fuel use.

Our role in minerals research is in identifying the extent and grade of mineral resources, both onshore and offshore. We are not actively engaged in research on coal because, apart from modern geological mapping, our assessment of locations, quantities and grades of coal resources was completed many years ago, and CRL Energy Ltd is undertaking modern research on, for example, coal gasification and combustion.

Within this context, our programme of research and technology transfer of geological resources has the following components:

- oil and gas (petroleum systems, frontier provinces, emerging technologies)
- geothermal (high temperature resource characterisation, physical and biological surface effects at low temperatures, sustainable development)
- minerals.

GNS Science

8.1 Oil and gas (petroleum systems, frontier provinces, emerging technologies)

The **benefits** for New Zealand that will accrue from our research include:

- growth in New Zealand's economy via increased royalties, taxes, regional employment, industrial expansion, export earnings, and import substitution derived from sustainable and environmentally responsible petroleum extraction
- improved security of energy supply (electricity and transport fuels) from the development and diversification of New Zealand's oil and gas resources
- bridging to a low-carbon economy and 90% renewable electricity supply through the use of natural gas instead of coal to minimise detrimental effects on the environment, particularly when used along with carbon dioxide capture and storage.

Situation

We are the only New Zealand entity with the specialist nationwide knowledge and skills in the geological processes that have formed our sedimentary basins, and that produced, migrated and trapped the hydrocarbon deposits within them.

Our research and technology transfer with respect to exploration and use of petroleum focuses on conventional oil and gas resources, unconventional gas hydrate resources, and carbon dioxide geo-sequestration to mitigate the atmospheric effects of fossil fuel use.

We undertake research into the geological and geochemical processes that result in the formation of oil and gas accumulations to support the petroleum industry in optimising exploration efficiency and the chances of new discoveries being made. This work underpins MBIE's (NZP&M) efforts to attract investment to New Zealand for new exploration. Our research capabilities align with the *New Zealand Energy Strategy* (March 2011) and are an essential element for the implementation of MBIE's *Petroleum Action Plan*.

A major part of our research has been centred on Taranaki Basin, due to industry needs and because this area contains most of the data from which new exploration concepts can be formulated. However, with the expanding focus of MBIE and industry, our attention will increasingly turn to frontier petroleum basins as and when new data become available⁴.

Our research is also positioning New Zealand to be a fast follower with respect to global exploitation of gas hydrate deposits as this becomes economically viable.

Gas hydrates are a potential new source of energy comprising a frozen form of natural gas bound in an ice-like structure. They are found in a stable form at appropriate pressures and temperatures in many parts of the world, primarily at shallow depths below the sea-bed, and are estimated to embody more energy than all known conventional oil and gas fields. New Zealand's resources may be among of the largest in the world, with the most promising deposits potentially being significantly greater than the Maui field.

⁴ This plan is in accord with a recommendation of our Strategic Science and User Advisory Panel

Work programme

1: Petroleum systems

This research addresses fundamental problems and geological uncertainties (technical risks) associated with the search for oil and gas in New Zealand's sedimentary basins. The focus is on mapping, analysing and quantifying the critical geological, geophysical and geochemical parameters that control how petroleum forms, migrates and is trapped. The aim is to improve prediction of petroleum accumulations and to expedite their discovery. We will add value to the knowledge gained from Taranaki Basin to assist in the search for new accumulations there. We will also use this knowledge and undertake corresponding research in other areas, to identify the next petroleum basin for development in New Zealand.

Whilst our contribution to petroleum supply is focused on finding new reserves, we hope eventually to contribute to production efficiency, by identifying and modelling critical factors controlling reservoir performance and flow. This will aid appraisal and development of new fields, optimise management of existing fields, and ultimately maximise the volumes of petroleum extracted.

2: Frontier provinces

This research focuses on establishing the geological fundamentals for discovering petroleum in the largely unexplored offshore sedimentary basins. Research will delineate and semiquantify critical parameters for ranking the prospectivity of these frontier basins. This will provide a technical basis for helping government and industry to prioritise future research and exploration investment.

Our initial focus will be on completing interpretations of the East Coast/Pegasus Basin and the Northland/Reinga Basin, and undertaking a new studies of the Canterbury/Bounty/Great South basins. The results will also be integrated with refined models of the tectonic evolution of New Zealand [see *Outcome F*]. This knowledge will improve predictions of the timing and volume of oil and gas generation throughout the region.

Later, the focus will move to other frontier basins such as Solander Basin, Challenger Plateau, New Caledonia Basin, Northland Plateau, Campbell Plateau basins, Pukaki basins, Monawai Basin, and the outer Bounty Trough. This work will require the acquisition of new data through MBIE's Petroleum Action Plan, international academic research voyages, or industry non-exclusive speculative surveys. The research priority for these remote basins will be determined in consultation with the relevant Ministries and the Petroleum Advisory Group.

3: Emerging energy technologies

This research is aimed at understanding New Zealand's gas-hydrate resources, and the environmental issues associated with their presence and future extraction. The immediate task is to acquire and evaluate data from selected offshore regions, in order to assess the distribution and quality of potential reservoirs, provide baseline environmental information, and compile critical parameters for modelling gas production. This will provide sufficient understanding of the gas hydrate systems to identify and rank exploration targets, to undertake scientific drilling to characterise those resources and, finally, to help achieve production of natural gas from the resource by 2021. Success would unlock a new source of indigenous fuel leading to energy self-sufficiency and the creation of a new export industry.

In partnership with Australian agencies, we have applied our parallel petroleum and structural geology research skills to investigate storage and environmental impacts of geosequestration of carbon dioxide in underground reservoirs, especially in deep saline aquifers and disused oil and gas fields. This work provides us with an on-going capability to advise Government on the implementation of geo-sequestration in New Zealand.

8.2 Geothermal

The **benefits** to industry that will accrue from our research include:

- renewable electricity generation at low risk and with low carbon dioxide emissions
- increased direct geothermal use and distributed electricity generation
- use of geothermal microbes for biofuel production and bio-remediation

The benefits to New Zealand that will accrue from our research programme include:

- formation of new industries and applications based on geothermal resources, leading to economic growth in the regions and for iwi/Māori
- provision of environmental indicators for informing policy development and sustainable management.

Situation

Geothermal energy is an indigenous, renewable resource that provides long-term, reliable base-load electricity generation, with lower costs and environmental impact than most other sources. It now supplies 14% of New Zealand's electricity, having risen from 10% five years ago, and is expected to supply 20% within the next ten years. In addition, the direct use of geothermal for heating purposes is even more efficient. Its use is consistent with the OECD's International Energy Agency's implementation of its Geothermal Implementation Agreement.

While a plateau is expected in the installation of new geothermal generation, the long leadtimes between research and it applications make it imperative that we, as the only national research provider with the required breadth of experience and disciplines, continue our research to support the eventual development of new deep and low-temperature resources.

Work programme

1: High temperature resource characterisation

Our research increases developers' confidence in exploration by reducing risks associated with deep drilling. Our field-specific investigations are providing definition of New Zealand's geothermal systems and resources with respect to their permeability, flow pathways, and fluid-rock interaction. Through geological (petrology, structure), geophysical (magnetotelluric, seismic, gravity, borehole logging), and fluid and heat-flow modelling, we are discovering the mechanisms controlling the flow of fluids and heat at 3-7 km depth. This work is enhanced by high-tech laboratory experiments that simulate the chemistry of geothermal systems at the temperatures and pressures encountered at even greater depth. We will advocate a deep 4-km well drilled in partnership with industry and the International Continental Scientific Drilling Program (ICDP) to investigate use of the deep heat resources of the Taupo Volcanic Zone.

2: Physical and biological surface effects at low temperatures

We anticipate that by 2025 use of low temperature geothermal resources can increase by at least 20% (i.e. an additional 2PJ, to 12PJ). This increase, and the development of new applications, will only be achieved with research that leads to a better understanding of shallow aquifers. We are quantifying environmental and ecological impacts of geothermal development, including ground deformation, induced seismicity, alteration of thermal features, ecological adaptation, and sustainability of microbiological biodiversity. We will continue to develop a knowledge-base of the microbial ecology of geothermal systems. These data will help us to discover the drivers that define microbial biodiversity, to understand how microbes alter geothermal features, and to identify unique microbial strains.

3: Sustainable geothermal development

Improved efficiency of energy extraction and enhanced security of supply come from longterm strategies for geothermal resource use, including engineering protocols and socioeconomic policies. Chemical research to reduce scaling and corrosion, and other innovative technologies will improve the viability of the industry. Social science research will help us understand cultural issues with geothermal resources and their management, and implications for future development. Engagement with end-users will build partnerships, increase awareness of the resources, and help to establish new opportunities for their use.

8.3 Minerals

The **benefits** for industry that will accrue from our research include:

• economic growth from increased royalties, taxes, employment, export earnings and import substitution, from environmentally responsible extraction of minerals.

Situation

MBIE's (NZP&M) minerals strategy focuses on improving knowledge of resources on land, as well as within our extended EEZ. Our leading role is in geological mapping and deploying deep-sea expeditions, supplemented by our specific capabilities in assessing the size and grade of mineral resources, developing tools to locate these resources, and formulating models to predict their occurrence. These are essential contributions for implementing MBIE's strategy, and for the identification and management of these resources by industry.

Work programme

1: Onshore prospectivity

Commencing in Northland and the West Coast⁵, we are providing government and industry with newly interpreted geochemical, aeromagnetic and radiometric information on mineralised terranes, Regional research of our continental basement is aimed at attracting exploration and emphasises that, geologically, New Zealand is a part of mineral-prospective eastern Australia. Studies of selected commodities (e.g. ironsands, clays, Platinum Group Elements, Rare Earth Elements) and localised deposits (e.g. gold at Reefton) complement the regional work. We will also raise awareness of New Zealand's mineral potential by undertaking outreach activities and site-specific assessments, as well as by providing information to local government for improving economic strategies and policies.

2: Submarine exploration

We are undertaking research on mineral prospects and deposits, principally seafloor massive sulphides, within the EEZ by acquiring high-resolution water-column data and seafloor bathymetric and geophysical maps, and undertaking petrological, geophysical and geochemical analyses⁶. The surveys depend upon international collaborative use of state-of-the-art technologies, such as manned submersibles, AUVs (autonomous underwater vehicles) and ROVs (remotely operated vehicles). They will provide information of sufficient quality that government agencies and industry stakeholders can make informed decisions on developing our offshore mineral resources. A new initiative, using knowledge and equipment gained from the submarine realm, is to investigate central North Island lake-beds for geothermal activity and mineralisation.

⁵ This plan is in accord with a recommendation of our Strategic Science and User Advisory Panel

3: Exploration pathfinders

Successful testing and adaption of commonly used overseas exploration methods, both geochemical and geophysical, to conditions specific to New Zealand (e.g. high relief and rainfall, high vegetation, moderate exposure of outcrops) and development of new ways of defining exploration targets will help industry to achieve its exploration goals. We will gain a better understanding of the geological processes involved in producing mineral deposits through innovative use and integration of available geochemical and geophysical data. This research is underpinned by further development of relevant mineral databases.

8.4 Indicators, collaborations and end-users

Key indicators of science quality

- Peer-reviewed journal papers
- Industry conference papers and invited conference presentations
- Invitations to participate in international industry fora and research consortia
- Invitations to run international short-courses and field workshops
- Feedback from stakeholders (conservation, government, iwi/Māori and industry)

Key indicators of impact of technology transfer over a three-year period

- Reduced exploration risk associated with the search for oil and gas
- Increased exploration activity in frontier regions by oil companies
- Enhanced geothermal generation quantity and efficiency, mitigation of environmental impacts, and public acceptance of geothermal extraction
- Increased mineral exploration activity in New Zealand and its EEZ

Key research collaborations

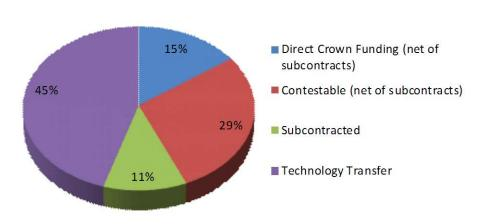
- MBIE (New Zealand Petroleum & Minerals)
- New Zealand universities and Crown Research Institutes (e.g. NIWA, Scion)
- Australia-New Zealand Integrated Ocean Drilling Program (IODP) consortium
- Overseas universities (especially in Australia, Canada, Chile, France, Germany, Japan, Switzerland, UK, USA)
- Overseas research institutes (especially in Germany, Japan, Korea, Australia, USA)
- Private sector partners in New Zealand and overseas

Key end-users

- Central government agencies (especially MBIE; also DoC, EECA, ERMA, MPI, MfE)
- Local government (especially Environment Bay of Plenty, Environment Waikato)
- Petroleum industry (exploration companies, utility companies, consultants)
- Research organisations and companies interested in carbon sequestration
- Geothermal production companies
- Iwi/Māori trusts and landowners with geothermal interests
- Biotechnology sector (biofuels, chemicals, drug discovery and enzyme providers)
- Mineral exploration and production companies
- New Zealand universities

9 Outcome B: Sustainable management of groundwater

Outcome B: to improve the sustainable management of and increase economic returns from groundwater resources



Groundwater (\$5.4m)

9.1 Groundwater

The **benefits** to New Zealand that will accrue from our research include:

 improved water management strategies through gaining a better understanding of New Zealand's groundwater resources and through scientifically defensible data sets, methods and models.

Situation

Groundwater accounts for roughly 30% of New Zealand's consumptive water use and is essential for environmental integrity, social well-being and economic productivity. The total asset value of our groundwater is about \$11 billion. Use of this asset is also an important factor in adaptation to climate change. Limits of sustainable allocation and/or capacities to assimilate pollutants have already been exceeded in many of the nation's aquifers. Stakeholders are calling for improved water management strategies, and there is consensus that improved management must stem from better understanding of the groundwater resource itself.

Government reforms following from the 2009 Cabinet Paper "New Start for Fresh Water" highlight the need for our research, and include a new National Policy Statement for Freshwater Management (2011), a fund for remediation of degraded water bodies, and the ambitious work programme proposed in Freshwater Reforms 2013 and Beyond (2013). All of these will rely on our research, which aims to assess the quantity and quality of groundwater resources across the country.

Work programme

Our research will significantly improve understanding of aquifer systems and is delivering tools for more effective management of groundwater resources. We have designed our research to impart to resource managers and users best practice methods for groundwater mapping, monitoring, data interpretation, modelling and reporting. Adoption of these methods by regional authorities will support justifiable and sound management decisions related to groundwater resources.

We will continue to operate the Water Dating Laboratory (WDL) and the National Groundwater Monitoring Programme (NGMP) and to provide data and interpretations to regional authorities. The NGMP provides a national perspective on groundwater quality, identifies spatial and temporal trends in groundwater quality and relates them to specific causes.

In the medium term we will develop regional three-dimensional spatial and temporal models of geology and groundwater flow and transport. Our long-term goal is to characterise New Zealand's aquifers and to map and model them in this way at the national scale, using innovative approaches and a consistent data format.

9.2 Indicators, collaborations and end-users

Key indicators of science quality

- Peer-reviewed journal papers
- Invited presentations at industry and science conferences
- Positive feedback from sector advisory groups regarding direction and delivery
- Invitations to run international short-courses and field workshops

Key indicators of impact of technology transfer over a three-year period

• Increased application of geological and geochemical aquifer models by regional authorities to improve groundwater management

Key research collaborations

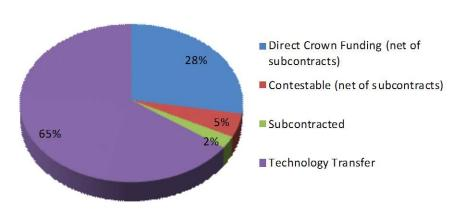
- New Zealand universities
- Other research organisations (e.g. ESR, Lincoln Agritech Ltd, private entities)
- Overseas universities

Key end-users

- 15 regional authorities
- Central government agencies (MfE, MPI, MoH, MBIE)
- MPI
- Other research organisations

10 Outcome C: Value from isotopes and ion-beam technology

Outcome C: to create value for New Zealand industry through the use of isotope and ionbeam technologies



Isotopes and Nuclear (\$6.2m)

New Zealand's position on nuclear-based energy and defence is well known. However, there are other uses of nuclear science that have economic and environmental benefits, without creating societal concerns. We focus on isotope and ion-beam applications that support the earth sciences in the broadest sense, and that use that infrastructure to gain other benefits⁶. We do not monitor radiation, which is done by ESR's National Radiation Laboratory, nor do we engage in radiotherapy research, which is done by the universities and the health sector. Our programme of research and technology transfer to industry has three components:

- air particulate matter pollution
- new materials
- isotope biogeoscience (discussed under Outcome F).

10.1 Air particulate pollution

The **benefits** to New Zealand that will accrue from our research include:

• ability of regulatory authorities to implement effective strategies for air pollution mitigation that result in improved health outcomes for New Zealanders.

Situation

Air particulate matter is a recognised health and environmental hazard, with two-thirds of New Zealanders living in urban areas that experience episodes of degraded air quality. Regulatory authorities are required to manage air quality in their regions (local air-sheds) to meet regulatory standards. Our research underpins MfE's *National Environmental Standards for Air Quality* as applied to local government, and informs MfE, MoH and NZTA about the

⁶ This approach is supported by our Strategic Science and User Advisory Panel

sources of air pollution for exposed populations. The determination of particle composition is crucial to identifying both anthropogenic and natural sources of air particulate matter.

Work programme

We will continue measuring the elemental composition of air particulates with ion beam technology, and identify sources, of local, regional and transboundary particulate matter pollution. We will broaden our research focus to urban areas throughout New Zealand to identify sources of air pollution. We will then extend our capability to include source-specific particle number, size distributions and hazardous chemicals to better identify the potential health risks to exposed populations. In the long term, we will establish a source-fingerprint database of air particulate matter in urban and rural areas. This will require systematic sampling at multiple sites to cover geographical and meteorological diversity, seasonal trends and transboundary air pollution events. This database would be the first of its kind and provide the baseline to underpin policy implementation. We will also transfer our expertise into related areas of research, such as air particulate matter in ice cores, where the focus is on southern hemisphere circulation and the effect of carbonaceous aerosols on climate.

10.2 New materials

The **benefits** for industry that will accrue from our research include:

• development of new materials for industry that will add significant value to the New Zealand economy.

Situation

Our nationally unique capability of accelerator ion-beam technology allows us to alter a material's properties by depositing other elements, atom by atom, within and on its surface. The primary drivers for this work are the private-sector high-technology enterprises for whom we are developing innovative nanomaterials. We are a member of the MacDiarmid Institute of Advanced Materials and Nanotechnology centred at Victoria University of Wellington and a member of the Materials Accelerator operated by the University of Auckland.

Work programme

The main current application of our unique ion implantation capability is the development of magnetic nanocluster bands comprising nanometre-size clusters of magnetic atoms (e.g. iron, cobalt, samarium), embedded in an insulating matrix (e.g. silica). Magnetic nanocluster bands have novel uses in magnetic sensors, miniature motors and data storage devices, with a potential global market of about \$4 billion. Expansion of this market is inhibited by the difficulty of controlling fabrication of these materials without using highly toxic methods that are difficult for manufacturers to employ. Our techniques overcome these hurdles. The research can generate significant revenue for New Zealand because there are established domestic companies, including our end-user collaborators, that manufacture or use high-performance magnets and devices. These linkages will provide a credible, rapid pathway to market. We plan to be an established provider of technology to industry of high-value sensors for security, non-destructive testing and environmental applications. We also see potential applications of ion-beam coatings and ion implantations for the heavy-metals industry (e.g. titanium and related alloy materials), biotechnology and medicine and, further out, possibilities for enhanced electrical energy storage.

10.3 Indicators, collaborations and end-users

Key indicators of science quality

- Peer-reviewed journal papers
- Invited presentations at industry and science conferences and workshops
- Invited presentations at government conferences and workshops
- Invitations to run international short-courses and field workshops
- Enhanced throughput, precision, reliability and versatility of accelerator mass spectrometry and stable isotope ratio mass spectrometry measurements

Key indicators of impact of technology transfer over a three-year period

- Implementation of mitigation strategies for air pollution that reduce maximum PM10 concentrations below the National Environmental Standards
- Industry interest or adoption of technologies for ion implanted materials
- Improved mitigation of agricultural and industrial pollution

Key research collaborations

- Crown research institutes (e.g. Landcare Research, NIWA)
- Callaghan Innovation Research Limited
- New Zealand and overseas universities, CSIRO
- IAEA Regional Cooperative Agreement, Republic of Korea

Key end-users

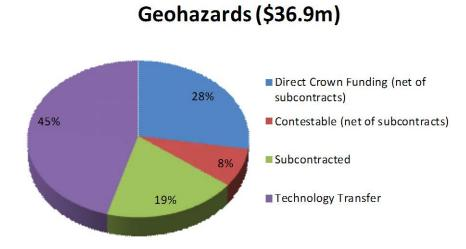
- Farmers and industry organisations
- Central government agencies (e.g. MPI, MfE, MoH)
- New Zealand Transport Agency
- Regional and City councils
- Nanomaterial production industry
- Sensor manufacturing industry
- New technology industries
- Other research organisations

18

11 Outcomes D and E: Hazards and geotechnical engineering⁷

Outcome D: to increase New Zealand's resilience to natural hazards and reduce risk from earthquakes, volcanoes, landslides, and tsunamis

Outcome E: to enhance the geotechnical engineering that underpins New Zealand's transport and energy infrastructure



The **benefits** to New Zealand that will accrue from our research include:

- reduction in risk and downstream effects from geological hazards
- increased resilience for New Zealand's buildings and infrastructure
- reduced loss of life, injury and trauma
- reduced insurance costs through better planning and engineering design.

The *Civil Defence and Emergency Management Act 2002*, and lessons from national and international disasters, are changing natural hazard management in New Zealand and other countries exposed to these perils. In partnership with EQC and LINZ, we operate GeoNet, the national network for monitoring earthquakes, volcanoes, tsunami and landslides. The data from this network provide critical underpinning information for all downstream research.

We host the Natural Hazards Research Platform and therefore, in addition to our geological hazard research, we carry responsibility for ensuring the Platform's success through effective research collaboration among its participants and effective research uptake by our end-users.

We provide key input for the formulation of the *New Zealand Loadings Standard* that is used in the design of all major buildings and infrastructure built in New Zealand. In addition, our research is used by international reinsurers for modelling their exposure to risk in New Zealand and hence the required levels of premium.

⁷ Outcomes D and E are discussed jointly because essential and urgent needs arising from the Canterbury earthquake sequence are focussing our geotechnical expertise on hazards issues

Because risk is the product of hazard and vulnerability, we are also engaged in engineering vulnerability research to underpin our advice to building and infrastructural asset owners. Finally, we undertake social science research to underpin our advice to MCDEM and other agencies, and to promote appropriate societal preparation for, and response to, natural hazards. The Canterbury earthquake sequence that commenced in 2010 will, for many years, give this area a national focus whose long-term importance cannot be overstated.

Our programme of monitoring, research and technology transfer comprises:

- hazard monitoring
- geological hazards
- risk and society
- resilient buildings and infrastructure.

11.1 Hazard monitoring

Situation

The GeoNet Project, funded by EQC and LINZ under long-term contracts, includes the communications infrastructure to transmit data to distributed data management and processing centres, and round-the-clock operation of these centres for civil defence advisory and emergency response purposes. In addition, all geohazards research for New Zealand, whether done here or overseas, relies heavily upon data from this network.

GeoNet comprises a broad infrastructure:

- seismographs to measure the magnitude location and characteristics of earthquakes
- satellite navigation receivers to measure crustal strain build-up and release
- seismic, geochemical, geodetic and remote sensing techniques for early detection and monitoring of volcanic unrest
- capability for nationwide landslide monitoring and response
- strong motion recorders to monitor building and bridge performance in earthquakes
- water-pressure sensors to detect the arrival and height of tsunami waves
- data management and processing centres
- communication networks and on-call 24/7 duty staff.

Work programme

Now that increased real-time coverage of the Canterbury region is in place we are enhancing coverage of the upper South Island, and monitoring of White Island and Tongariro volcances that have entered periods of unrest and eruptive activity. Our priorities are still to improve speeds for earthquake location and increase the depth of derived information, for example immediate ShakeMap information and short-term earthquake probabilities. End-user linkages, technical research, and public outreach remain important activities.

We also aim to maintain our leading-edge capability by updating technology through time, improving "best-practice", and enhancing operations in all areas of the GeoNet facility. These are all possible if current resource levels are maintained in real terms.

At the same time significant research projects, especially scientific drilling, will be supported. If more investment were available, capability improvements would be possible, such as more borehole sensors for seismic tremor research, ocean bottom sensors, very fast earthquake location, local tsunami warning, earthquake early warning, and very precise geospatial information availability.

11.2 Geological hazards

Situation

Research conducted under the Natural Hazards Research Platform has the goal of mitigating the impacts of natural hazards for New Zealand. The research themes we lead focus on developing quantitative models of geological processes such as earthquake, volcano, landslide and tsunami activity. The aim is to understand the processes driving the geological hazards and hence the estimation of the future likelihood and size of their occurrence. The research results are used directly for applied research projects such as improvements to engineering design standards and multi-hazard risk assessments for the insurance industry. Our work-plans are still strongly influenced by requirements resulting from the Canterbury earthquakes, and the need to apply the lessons learnt to other parts of the country.

Work programme

Data gathered by GeoNet and specific field projects will continue be analysed using methods developed both in New Zealand and overseas to understand why volcanoes, earthquakes, landslides and tsunami occur at which locations, at which frequencies, and in which magnitude range. From this fundamental understanding and assessment of each hazard, quantitative comparisons between different hazards (a "multi-hazards" approach) will be developed using probabilistic modelling methods for individual and integrated perils.

11.3 Risk and society

Situation

The scope of the Natural Hazards Research Platform includes research on how well society is prepared for and responds to geological hazards, as well as weather-related perils for which NIWA undertakes the physical science research. Policy and planning research builds knowledge about good practice and increases the uptake of hazards knowledge by policy makers, land-use planners, communities and iwi/Māori through the adoption of appropriate land-use practices and public policy.

Community resilience research explores the relationship between risk perception, risk acceptance, evaluation of personal competencies and capabilities, and preparedness at community, organisational and individual levels. Emergency management research directly assists the CDEM sector in developing strategies to improve procedures, and crisis management methodologies, including warnings. Disaster recovery research assists community recovery by improving our understanding of the process.

The Platform research is aligned with the National CDEM Strategy, and with other strategies of government agencies, responsible for reduction, readiness, response and recovery from natural hazard events and processes.

Work programme

Geological hazard models provide the hazard component of the risk equation. We will continue enhancement of the RiskScape multi-hazard impact and risk assessment tool, along with related models. Risk models include data on different vulnerabilities in different parts of New Zealand and on the age and quality of buildings and infrastructure. These models are developed through continuous engagement with users, namely emergency management authorities, response planners, and lifeline utility operators. Outputs will underpin emergency management and response decisions with consistent, rational, risk-informed information, enabling prioritisation of both mitigation and response planning measures. As a consequence New Zealand will have an evidence base upon which to

prioritise expenditure for enhancing overall resilience to natural hazards through reduction of both social and economic impacts of at-risk communities.

Social science and land-use planning related to natural hazards are a distinctive part of our research. We will identify success factors so that individuals and organisations are motivated and able to prepare, respond, and recover from natural hazard events. The outcome will be the creation of well-prepared and resilient communities. A key to success is the participation of communities in the scoping and design of the research and application of research findings to evidence-based policy and practice. This will be done both formally through advisory groups and through direct discussions with specific research users at an individual project level.

We will use the knowledge about hazard events and the risks they create to: (i) engage with communities of all types and stakeholders at all levels to better understand functions, needs, cultural and economic contexts; (ii) develop improved disaster management strategies; (iii) develop improved organisational systems to recover economic competitiveness after hazard events; (iv) develop quantitative assessment of options for hazard mitigation, advocating the appropriate mix of reduction, readiness, response and recovery activity.

11.4 Resilient buildings and infrastructure

Situation

Engineering geology is an essential underpinning component of all infrastructure projects, including those addressing geotechnical problems clearly related to natural hazards. With the relatively recent realisation that New Zealand needs to make a significantly increased investment in national infrastructure, more research to inform these large investment decisions is essential. The recent Canterbury earthquakes have highlighted these issues⁸.

Our work supports engineering consultancies through the provision of engineering geological information on, for example, geological structures and rock properties that underpin national standards. We also provide the key ground shaking parameters used in formulating the *New Zealand Loadings Standard* and hence the design of all major buildings and infrastructure in this country.

Work programme

Our projects include site-specific investigations to inform construction design, advising on the safest locations for lifeline networks (e.g. for transport, electricity, gas, water), and regional assessments based on a common problem (e.g. low soil strength).

Our capability in ground-structure interaction, a key area of research if structures and lifelines are to remain operational during and after strong shaking, will over the next several years be largely diverted to issues arising from the Canterbury earthquake sequence. New knowledge gained from this research will be applicable to other parts of the country. The research, with many collaborators, will involve slope stability issues in the Port Hills, impacts of liquefaction on underground services, and impact of ground conditions on building performance. Building design philosophy will be revisited to achieve acceptable levels of impact from strong ground motions.

⁸ This has also been noted by our Strategic Science and User Advisory Panel

11.5 Indicators, collaborations and end-users

Indicators of science quality

- Peer-reviewed journal papers
- Invitations to run international conferences, short-courses and workshops
- Invited presentations at science and industry conferences
- Invited presentations at government conferences and workshops
- Data uptake by researchers (science and engineering)
- Success in obtaining New Zealand or international research funding

Indicators of impact of technology transfer over a three-year period

- Improved planning for rapid response to geohazard events
- Improved infrastructure design for earthquake protection
- Enhanced warning systems and mitigation strategies for volcanic eruptions and tsunami
- Advanced qualitative and quantitative landslide hazard assessment and mitigation
- More sustainable land use and greater economic resilience to geological hazards
- Results of research embedded in design codes and standards (e.g. NZS 1170.5 & NZS 3604)

Key research collaborations

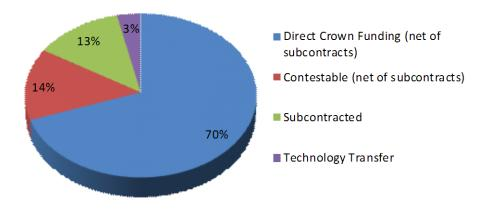
- End-users who provide data to be combined with our data
- New Zealand universities
- NIWA
- Central government agencies (LINZ, DoC, MCDEM, New Zealand Defence Force)
- Equipment and service providers

Key end-users

- Central government agencies (MBIE, DoC, LINZ, MPI, MCDEM, MFAT, MoH, MoE)
- Local government (regional councils, territorial authorities, Local Civil Defence Emergency Management Groups, Local Government New Zealand)
- Emergency management sector (MCDEM, Local Civil Defence Emergency Management Groups, MetService, hazards consultancies)
- International agencies (international data centres, Pacific Tsunami Warning System, overseas universities and research organisations)
- Engineering industry (surveyors, large infrastructure projects, structural engineering and geotechnical consultancies, Lifeline Engineering Group)
- Transport sector (Civil Aviation Authority of New Zealand, airlines, Maritime New Zealand, New Zealand Transport Agency, infrastructure operators)
- Building industry (MBIE, BRANZ, Standards New Zealand, construction companies)
- Energy sector (DamWatch, production companies, utility and infrastructure operators)
- Insurance sector (EQC, ACC, underwriters and re-insurers, insurance companies)
- Education sector (schools, polytechnics and universities)
- New Zealand researchers (e.g. universities, CRIs)
- New Zealand public (radio, television, electronic and print news media, general public)

12 Outcome F: Understanding geology and past climates

Outcome F: to increase understanding of the geology and past climates of New Zealand, the Ross Dependency and Antarctica



Geology and Past Climates (\$6.6m)

The **benefits** to science that will accrue from our research include:

 provision of geological, geochemical and geophysical maps for other researchers whose work enhances geological resource evaluation and geohazard assessment

The **benefits** to New Zealand that will accrue from our research include:

- sustainable infrastructure and land-use planning taking into account local geology and New Zealand's active tectonic environment
- the national surveying datum and precision surveying methods underpinned by geodetic research and monitoring
- evidence for government policy and industry responses to climate change and other environmental issues, leading to enhanced environmental and societal well-being.

A crucial role for the earth sciences is to explore New Zealand and its territories. This leads to compilations of onshore and offshore geological, geochemical and geophysical maps of our region, and understanding of the dynamic processes acting at and adjacent to the tectonic plate boundary. This knowledge of the rocks, structures and processes that form New Zealand and its territories, including the foundations of our cities, underpins much of our other research. Key aspects are the definition of the nation's territorial and cadastral boundaries, and the geological makeup of New Zealand's vast EEZ and Extended Continental Shelf. This off-shore region represents 96% of our territory, but remains poorly explored with its geological structures and resources being largely unknown.

It is also of great importance, both globally and within New Zealand, to understand the Southern Hemisphere environmental history that is recorded in rocks, fossils, and ice. In particular, key Southern Hemisphere data on past global climate-change events, including ancient "climate shocks" are important for global climate models. Some of these shocks are comparable in scale, rate and drivers to inferred post-industrial anthropogenic greenhouse

warming. Research in paleoclimate uses a wide range of capabilities, including paleontology, stratigraphy and geochemistry. This work will form an import contribution to the IPCC's 5th Assessment Report. Another key component is isotope biogeochemistry that uses accelerator mass spectrometry (AMS) and isotope ratio mass spectrometry (IRMS). Our national AMS and IRMS facilities support our capability to develop 2D and 3D 'isoscapes' at catchment to continental scales. These compile measurements of isotopes as natural tracers of the development of environments across space and through time. Isoscapes also underpin hydrology, petroleum exploration, forensics and biological product-authentication.

Our programme of research and technology transfer has the following components:

- isotope biogeoscience
- paleoclimate
- biostratigraphy
- regional geology
- tectonics, structure and landscape evolution.

12.1 Isotope biogeoscience

Work programme

We are working toward national mapping of isotopes leading to better understanding stocks and flows of carbon, nutrients and water. Environmentally, this research connects efforts to understand past climate and environments with present-day environmental issues. With respect to economic growth, this research supports biological and geological industry (Outcome C). Our carbon-cycle research focuses on soil carbon dynamics and verification of fossil fuel CO₂ emission inventories using radiocarbon as a tracer. This work will support the New Zealand emission trading scheme and future global agreements. Analysis of the hydrogen and oxygen isotope composition of precipitation underpins ice-core research and forms a key part the isoscapes that are increasingly supporting hydrologic research and the authentication of sources of biological products. In the future, an array of such isoscapes will provide on-going benefits to industry, with additional outcomes in the areas of monitoring global change, exploring for oil and gas, and authenticating agricultural products.

12.2 Paleoclimate

Work programme

We will improve understanding of past climate changes in the Southern Hemisphere by: (i) quantifying the relative roles of high- and low-latitude drivers on climate change in the New Zealand region; (ii) identifying factors that govern the stability of the Antarctic Ice sheets and the magnitude of related sea-level changes; (iii) identifying how past periods of global warming affected regional climate and ocean circulation; and (iv) contributing to research on the carbon cycle that underpins carbon accounting and modelling of productive and natural ecosystems. We will undertake biostratigraphic and paleoenvironmental interpretation of onshore and offshore sedimentary archives, and physical, chemical and isotopic analysis of ice cores from New Zealand and Antarctica. This will contribute data, interpretations and expertise to numerical modelling of climate and the carbon cycle. The research will make extensive use of information from the New Zealand Fossil Record File and the National Paleontology Collection. Participation in international scientific drilling consortia, in particular ANDRILL and the Integrated Ocean Drilling Program (IODP) is critical to our research.

12.3 Biostratigraphy

Work programme

Our research is focused on the provision of well-managed databases and collections for use by a wide range of in-house, academic, business and private researchers. Coupled to this is biostratigraphic and chronostratigraphic research to improve calibration of the New Zealand geological timescale to the international timescale, especially for the interval of most relevance to both climate-change research and petroleum sector focus, i.e. the last 80 million years. As the national custodian of the Fossil Record File and the National Paleontology Collection, we will continue upgrading and refining these records, in conjunction with the associated taxonomic studies.

12.4 Regional geology

Work programme

We will release the recently completed nationwide 1:250,000 geological mapping QMAP project as a seamless GIS dataset incorporating Active Fault Database data and emerging international standards for terminology and data model design. We will adopt national and international standards in the PETLAB National Rock and Geoanalytical Database. We will also undertaking detailed geological mapping of urban centres (Christchurch, Napier-Hastings, Dunedin) and areas of proven or potential geological resource (Otago, West Coast and Northland). Complementary research into the age and origin of basement rocks, involving petrological, geochemical and geochronological analysis, will lead to improved understanding of crustal processes. This research provides fundamental underpinning information for our other outcomes, and for many external research programmes. Knowledge transfer is principally via published geological maps and GIS data files.

12.5 Tectonics, structure and landscape evolution

Work programme

Information on current and past crustal motion will be acquired from land and marine geological and geophysical surveys, investigation of ancient and active faults, analysis of earthquake occurrences over all magnitudes, and GPS and satellite observations. Research will include investigation of offshore structure and tectonic history, onshore active deformation patterns, and the nature of subduction, rifting and continental collision. We will use numerical modeling to consider the interactions between active tectonics, volcanism, landscape evolution, climate, sea level, and human activity. This information underpins other geoscientific research programmes within and external to GNS Science of direct benefit to New Zealand, and includes a unique bridge between plate tectonics and global change that feeds into environmental management and policy development. The research leverages considerable co-funding through widespread national and international collaborations.

12.6 Indicators, collaborations and end-users

Key indicators of science quality

- Peer-reviewed journal papers and geological maps
- Invited presentations at science conferences and government workshops
- Invitations to prepare and referee IPCC reports
- Invitations to run international short-courses and field workshops
- Success in obtaining New Zealand or international research funding
- Success with IODP/ICDP drilling proposals

Key indicators of impact of technology transfer over a three-year period

- Geological map sales and data downloads
- Accurate surveying methods and a national surveying datum underpinning land title
- Development of long-term national and regional strategies for mitigation of and adaptation to the effects of anthropogenic global warming
- Use of results in primary, secondary, and tertiary education

Key research collaborations

- Antarctica New Zealand
- Climate and socio-economic modellers in New Zealand and overseas
- Community Surface Dynamics Modelling System (US)
- CRI and university partners in DrillNZ
- New Zealand, US, German and Italian partners in the ANDRILL program
- International paleoclimate researchers, including participants in IODP and ICDP
- Crown Research Institutes (especially Landcare Research, NIWA)
- MBIE
- National Science Foundation (US) research programmes
- New Zealand universities
- Partners in the Joint Antarctic Research Institute (Victoria University of Wellington, NIWA, University of Otago, University of Canterbury)

Key end-users

- Energy production companies
- Industry, utility companies and consultancies
- IPCC
- International science community, especially Antarctic Climate Evolution community
- LINZ
- MPI
- MCDEM
- MBIE
- MFAT
- MfE
- Regional Councils and Territorial Authorities
- Local iwi/Māori
- Other GNS Science and university research programmes, especially those on petroleum, mineral wealth, groundwater and natural hazards

13 Additional outcomes: Outreach and education

We contribute to outcomes additional to those given in our Statement of Core Purpose.

13.1 Public knowledge of research results

It is essential that we communicate the results of our science to the public. We do this not only from a sense of social responsibility, but also because a better public understanding of science will result in better decision-making, in addition to the more obvious economic, societal, and environmental benefits for New Zealand.

Work programme

Our communications programme comprises seven main elements:

- provision of public information of both immediate and enduring interest, through our public websites (<u>www.gns.cri.nz</u> and <u>www.geonet.org.nz</u>) and social media
- engagement with the news media to bring to the public's attention those of our achievements that are of immediate interest
- curriculum-linked educational material and lesson-plans to primary and secondary schools, through engagement with teachers nationwide and, where possible, with local schools
- authorship of books for mainstream publishing houses
- partnerships with the museum sector, especially Te Papa Tongarewa, to up-skill curators and provide visitors with object-focused information and experiences
- organisation of the monthly Wellington and Lower Hutt Café Scientifique events having science staff available to speak to a wide range of audiences upon invitation.

Key indicators of impact of knowledge transfer over a three-year period

- Website visitor numbers and downloads
- News media exposure
- Museum exhibition visitor numbers
- Number of teachers using our material

13.2 Graduate education

Our capabilities and facilities support earth science, isotope and ion-beam education in universities and make a key contribution to graduate education in New Zealand in areas where new employment opportunities can be created through linkages with our commercial clients. This is most effectively, but not exclusively, done under formal agreements (e.g. Graduate Research School of Earth Sciences at Victoria University of Wellington, Joint Centre for Disaster Research at Massey University), which involve joint staff appointments.

Work programme

Our graduate education programme comprises three main elements:

- supervision of MSc and PhD students at all New Zealand universities
- teaching of post-graduate courses that would not otherwise be taught
- provision of student scholarships.

Key indicators of impact of technology transfer over a three-year period

- Number of students taught or supervised
- Number of universities benefiting from our support.

14 Science performance descriptors (metrics and narratives)

Tables 2-6 give the performance descriptors, including both metric and narrative information, upon which we will report annually. Other information, of a commercial-in-confidence nature, will be included in quarterly reports to the shareholders.

Implementation of our human resource policies, including recruitment, training and career path provisions, is designed to optimise talent recruitment, and our staff retention figures and other metrics show how we will measure our success in being a good employer.

Table 2: Human resources descriptors

Full-time equivalents (FTEs)
Scientists and specialists
Science support
General support & management
Distribution of science effort (FTEs)
Science
Technology transfer
Staff turnover
Training & development (\$000)
ACC workplace safety accreditation
Work days missed due to injury ¹
Staff engagement (% proud to work for GNS Science) ²

¹ number of staff involved will also be reported

² this will not necessarily be measured every year

Table 3: User input descriptors

Number of user Advisory Groups
Number of user Advisory Group meetings
Narrative on in-kind support provided by end-users (with dollar values if possible)
Narrative examples of input from Advisory Groups

Table 4: Research collaboration descriptors

Number and percentage of joint peer-reviewed publications with other NZ or international institutions Number of visiting researchers hosted Value of research contracts to other research organisations (incl % to NZ universities) Value of research contracts from other research organisations (incl % from NZ universities) Number of graduate scholarships funded Number of graduate students supervised

Narrative on scientific facilities provided to other science organisations (with dollar value if possible)

Narrative on scientific facilities provided by other science organisations (with dollar value if possible)

Our technology transfer and science performance indicators show how we will measure our achievement of excellence in these areas.

Table 5: Technology transfer descriptors Technology transfer effort (FTEs)	
Number of commissioned reports to users	
Total revenue received from clients	
Number of new patents registered	
Number and value of IP licensing (incl technologies, products, services) in NZ and overse	as
Client feedback average score (out of 10) with standard deviation	
Number of projects achieving outcomes or creating opportunities for iwi/Māori	
Number of international fora with staff representing NZ	
Database use	
Number of databases accessible to the public via the web	
Registered external users of GNS Science data	
Number of users accessing the GNS Science website (per annum figure + daily peal	:)
Number of users accessing the GeoNet website (per annum figure + daily peak)	
Narrative on in-kind support contributed by clients (with dollar value if possible)	
Narrative on users who have adopted technology or knowledge	

Table 6: Science descriptors

Science effort (FTEs - in preceding calendar year)

Number of peer-reviewed science papers and book chapters (in preceding calendar year)

Number of research monographs and maps (in preceding calendar year)

Number of other journal papers and publicly available science reports (in preceding calendar year)

Publication rate (peer-reviewed science papers/monographs/chapters per science FTE)

Total number of citations of science publications for each of the five preceding calendar years

Use of science - h_1 -score (number of science publications cited at least this number of times)

Scientist visibility - h_2 -score (number of staff with an *h*-score of at least this number)

Total number of international and significant New Zealand awards, and invitations to participate on international committees and editorial boards, per annum.

Number of new Marsden-funded projects

Narrative on key research results

15 Financial performance indicators and targets

Our financial systems enable us to operate in a financially responsible manner and remain financially viable. We budget to deliver an appropriate rate of return on equity. Table 7 gives the financial performance indicators upon which we will report annually. Other information, of a commercial-in-confidence nature, will be included in quarterly reports to the shareholders.

Table 7.1 manetal performance indicators and targets					
Year ending 30 June	2013 forecast	2014 budget	2015 outlook	2016 outlook	
Return on equity ¹	5.2%	8.1%	8.1%	8.1%	
Non-government revenue ²	44.5%	46.6%	47.9%	49.8%	
Return on assets	3.8%	6.7%	7.4%	7.7%	
Operating margin	9.4%	10.8%	11.1%	11.2%	
NPAT margin	1.9%	3.0%	3.2%	3.3%	
Profit per FTE (\$000) ³	18.8	22.7	23.9	24.5	
Chargeable time of science staff (%)	74%	75%	>75%	>75%	
Quick ratio	1.31	1.21	1.28	1.33	
Equity ratio ⁴	58.9%	62.6%	65.2%	67.3%	
Tech transfer & contestable revenue ⁵	63.3%	65.3%	66.3%	67.7%	
Revenue growth	0.3%	5.6%	3.0%	4.4%	
Tech transfer revenue growth	-3.4%	14.6%	8.3%	11.3%	
Capital renewal (\$000)	6,900	6,000	7,000	7,000	
Return reinvested	4.3%	7.3%	8.1%	8.1%	

Table 7: Financia	performance	indicators and targets
-------------------	-------------	------------------------

¹ after development expenditure

² proportion of revenue that is not from Direct Crown Funding, contestable MBIE contracts, or Marsden Fund projects

³ profit is earnings before interest, tax, depreciation and amortisation

⁴ ratio of shareholder's funds (or total equity) to total assets expressed as a %, as determined by the Company's accounting policies and set out in the balance sheet

⁵ proportion of revenue that is from commercial operations and contestable funding

16 Information to be reported

16.1 Quarterly and half-yearly reports

Quarterly reports will be provided confidentially to our shareholders and will state financial performance for the quarter and year-to-date against budgets, provide updated year-end forecasts, and provide a commentary on performance for the period. The commentary will focus on material variances and how these are being addressed. The reports will also comment on major scientific and operational achievements for the period and the outlook for the next period.

The half-yearly report will be delivered to shareholders within two months of the end of the first half of each financial year and will include:

- a commentary on performance for the period
- a description of scientific and technological highlights for the period
- unaudited income statement, balance sheet, and statement of cash flows, with notes
- certification by the Board that the Company has operated in accordance with the Crown Research Institutes Act 1992 and Companies Act 1993 during the period.

16.2 Annual Report

The annual report will be delivered to shareholders within three months of the end of each financial year. It will report on the operations during the financial year of the consolidated Company and, separately, of any subsidiaries. It will comply with the reporting provisions of the Public Finance Act 1989, the Companies Act 1993, the Crown Research Institutes Act 1992, and the Crown Entities Act 2004.

The report will include:

- performance against targets in the SCI for the year, and the comparative figures for the previous year; this will include reporting on science performance in metric and narrative form
- a commentary on performance for the period
- an account of deployment of Direct Crown Funding
- a description of scientific and technological highlights for the period
- a description of other highlights for the period
- audited income statement, balance sheet, statement of cash flows, and accounting policies together with notes to the accounts
- the auditor's report on the financial statements
- a statement of responsibility to accompany the financial statements
- certification by the Board that the Company has operated in accordance with the Crown Research Institutes Act 1992 and Companies Act 1993 during the year.

16.3 Other information to be reported

We will supply any other information required by the shareholders, pursuant to Section 20 of the Crown Research Institutes Act 1992.

17 Commercial value, dividend policy, and compensation

17.1 Commercial value

Section 16(3) of the CRI Act requires the Company to furnish an estimate of the current commercial value of the Crown's investment. The GNS Science Board is satisfied that the net asset position (or total equity) as at 30 June 2012 is a fair and reasonable indication of the commercial value of the Group. The net asset position as shown in accordance with the company's accounting policies for 30 June 2012 was \$26.8 million.

17.2 Dividend policy

Our dividend policy is that all funds surplus to the Company's investment and operating requirements, as determined by the principles outlined below, will be distributed to the shareholders. In determining surplus funds consideration will be given to:

- providing for capital investment requirements (including equity investments) without recourse to the Crown for equity injections to the Company
- opportunities for internal development expenditure
- the Company's working-capital requirements (including subsidiaries and businesses in which equity is held)
- the short, medium, and long-term financial viability of the Company, including its ability to repay debt
- risks of meeting our financial targets

• the obligations of the Directors under the Companies Act 1993 and other statutes.

The Board will detail, in a submission to shareholding Ministers, within two months of the end of each financial year:

- the amount of dividend (if any) recommended to be distributed to the shareholders
- the percentage of tax-paid profits that the dividend represents
- the rationale and analysis used to determine the amount of dividend.

Year ending 30 June	2013 forecast	2014 budget	2015 outlook	2016 outlook
Equity (\$000)	28,036	30,156	32,718	35,489
Dividends (\$000)	250	250	-	-

Table 8: Forecast levels of shareholders' equity and proposed dividends

17.3 Compensation

Where the Crown wishes us to undertake activities or assume obligations that will result in a reduction of our profit or net worth, the Board will seek compensation sufficient to allow the Company's position to be restored.

No compensation is currently being sought from the Crown.

18 Accounting, investment, procurement of services, and other business policies

18.1 Accounting policies

The Institute of Geological and Nuclear Sciences Limited is established under the Crown Research Institutes Act 1992 and the Companies Act 1993. Our subsidiary companies, Isoscan Limited, Isoscan Food Limited, Geological Surveys (New Zealand) Limited, GNS Science International Limited and Geological Risk Limited are established under the Companies Act 1993. Our principal activities are to undertake geoscience and isotope science research, development and consultancy, predominantly in New Zealand.

The Company's financial statements have been prepared in accordance with Section 17 of the Crown Research Institutes Act 1992, the Public Finance Act 1989, the Companies Act 1993 and the Crown Entities Act 2004, and in accordance with New Zealand generally accepted accounting practice. They comply with New Zealand equivalents to International Financial Reporting Standards (NZ IFRS) and other applicable Financial Reporting Standards, as appropriate for profit-oriented entities. The financial statements also comply with International Financial Reporting Standards (IFRS).

The financial statements of the Group and Company are prepared on an historical cost basis, except that derivative financial instruments are recognised both initially and subsequently at their fair value.

The financial statements are presented in New Zealand dollars and all values are rounded to the nearest thousand dollars. The functional currency of the Group is New Zealand dollars.

Subsidiaries are those entities controlled by the Company. Control is achieved where the Company has the power to govern the financial and operating policies of an entity to obtain benefits from its activities. The financial statements of subsidiaries are included in the

consolidated financial statements using the purchase method of consolidation. The effects of intra-group transactions are eliminated in the consolidated financial statements.

Investments in subsidiaries are recorded at cost in the Company's financial statements.

Joint ventures are contractual arrangements with other parties, in which the Company or its subsidiaries have joint and several liability in respect of costs and liabilities and shares in any resulting output. The Company's share of the assets, liabilities, revenues and expenses of joint ventures is incorporated into the consolidated financial statements on a line-by-line basis using the proportionate method.

In applying the Company's accounting policies, there is the requirement for judgements, estimates and assumptions to be made about the carrying amounts of some assets and liabilities. The estimates and assumptions are based on historical experience and other relevant factors. Actual results may differ from these estimates. The areas where critical estimates and judgements have been made include property, plant and equipment, intangible assets, impairment of assets and liabilities, employee benefits, and the valuation of work in progress.

Further detail in respect of the accounting policies for the Company and Group are set out in the GNS Science Annual Report for the year ended 30 June 2012. No significant changes in accounting policies are envisaged between the above policies and the budget and forecast information included in this document.

18.2 Shareholder consent for significant transactions

The Board will obtain prior written consent for any transaction or series of transactions involving full or partial acquisition, disposal or modification of property (buildings, land and capital equipment) and other assets with a value equivalent to or greater than \$10 million or 20% of the Company's total assets (prior to the transaction), whichever is the lesser.

The Board will obtain prior written consent of shareholding Ministers for any transaction or series of transactions with a value equivalent to or greater than \$5 million or 30% of the Company's total assets (prior to the transaction) involving:

- acquisition, disposal or modification of an interest in a joint venture or partnership, or similar association
- acquisition or disposal, in full or in part, of shares or interests in a subsidiary, external company or business unit
- transactions that affect the Company's ownership of a subsidiary or a subsidiary's ownership of another entity
- other transactions that fall outside the scope of the definition of the Company's core business or that may have a material effect on the Company's science capabilities.

18.3 Investments in capital assets

We will invest in capital equipment and facilities that will enhance our ability to develop our business and provide an appropriate rate of return on the investment. Return on investment will be monitored in order to provide a basis for future investment decisions.

18.4 **Procurement of services**

We will re-assess the procurement of services, facilities and resources that may be shared among the Crown Research Institutes. This assessment will involve working with the other seven CRIs to identify any duplications of effort where cost savings, efficiencies, or quality improvements may be achievable.

18.5 Databases and collections

The Company has detailed policies on data and information ownership, access and pricing. We will comply with all relevant legislation and regulation pertaining to ownership, access and pricing of data and information. We will own and intellectually protect as much copyrighted data and information as it is reasonable to retain.

We allocate a portion of our Direct Crown Funding for maintaining our databases and collections, and facilitating their wider use.

We will not dispose of, without the prior permission of the shareholders, any of the following Nationally Significant Databases and Collections for which we have accepted responsibility:

- National Petrology Reference Collection and PETLAB Database
- National Groundwater Monitoring Programme
- New Zealand Fossil Record File (with Geoscience Society of New Zealand)
- Regional Geological Map Archive and Data File
- New Zealand Paleontological Database and Collection
- National Earthquake Information Database
- New Zealand Geomagnetic Database
- New Zealand Volcano Database.

We will not dispose of any other database or collection we consider to be of national significance without first discussing this with the shareholders. Regard will be held to the CRI Act and the Public Records Act when disposing of any database or collection.

We will provide full access to data and information that has been funded by the Crown, unless this is not to New Zealand's benefit. Reasons for restricting access may include the potential loss of valuable intellectual property to other nations, public control when facing impending geological disaster, or management over newly discovered and valuable mineral resources. We will also provide specific access to data and information funded from our own resources, in compliance with the obligations of the Commerce Act, the Official Information Act and the CRI Act. The Company will charge an appropriate access fee for the data and information we own, depending upon the funding source and the nature of the end use.

We will advise shareholders of any dispute regarding the terms of access and use of any Nationally Significant Database or Collection. The Company will make all reasonable attempts to settle the dispute with the disputing party. We will refer the matter to shareholders in the absence of any agreement within 30 days of notification of a dispute. Any decision by the shareholders will be binding on the Company.

19 International agreements

The co-operation agreements and arrangements that we have with international organisations are set out below. The Company will inform shareholding Ministers in writing well in advance should it plan to dissolve any formal international agreement for which we have responsibility.

The Company officially represents New Zealand on the following international bodies to ensure New Zealand input to planning groups and the development of international standards. In some cases, membership is in part financially supported by government agencies (e.g. MFAT, MBIE):

- Australia New Zealand Minerals and Energy Council Chief Government Geologists Conference (ANZMEC CGGC)
- Australian Institute of Nuclear Science and Engineering (AINSE)

- International Atomic Energy Agency Regional Co-operative Agreement (IAEA RCA)
- Incorporated Research Institutions In Seismology (IRIS)
- International Consultative Group on Food Irradiation.
- International Energy Association (IEA) Geothermal Experts Group
- OECD International Energy Agency Geothermal Annex (GNS Science holds Secretariat)
- Pacific Tsunami Warning and Mitigation System (Intergovernmental Oceanographic Commission, UNESCO)
- United Nations Comprehensive Test Ban Treaty Working Group.

The Company is a Member of, or represents New Zealand, on unions and associations of the International Council of Scientific Unions (ICSU), and other international scientific committees, specifically:

- International Association of Geochemistry and Cosmochemistry (IAGC)
- International Association of Seismology and Physics of the Earth's Interior (IASPEI)
- International Association of Volcanology and Chemistry of the Earth's Interior (IAVCEI)
- International Atomic Energy Agency (IAEA)
- International Continental Scientific Drilling Programme (ICDP)
- International Geological Congress (IGC)
- International Union of Geological Sciences (IUGS)
- International Union of Geodesy and Geophysics (IUGG)
- Scientific Committee on Antarctic Research (SCAR)
- Southern California Earthquake Center (SCEC).

In addition, the Company has Memoranda of Understanding with the following overseas institutions. These usually provide for the exchange of staff between institutions on collaborative programmes and in some cases partial funding for new research initiatives:

- International Atomic Energy Agency (IAEA)
- Cooperative Research Centre for Greenhouse Gas Technologies (CO2CRC) (Australia)
- Geoscience Australia
- Chilean National Commission for Scientific and Technological Research (CONICYT)
- China Earthquake Administration (formerly State Seismological Bureau), China
- China Geological Survey (CGS)
- Hebei Bureau of Prospecting and Development of Geology (China)
- Institute of Geology and Institute of Mineral Resources (China)
- Ministry of Geology and Mineral Resources, China (MGMR)
- Nankai University (China)
- University of La Reunion (France)
- Helmholz Centre Potsdam GFZ German Research Centre for Geosciences
- Geological Survey of Japan (GSJ)
- Japanese National Institute of Advanced Industrial Science and Technology (AIST)
- Japan Marine Science & Technology Centre (JAMSTEC)
- New Energy and Technology Development Organisation, Japan (NEDO)
- Jeonnam Regional Environmental Technology Development Centre (JETeC, South Korea)
- Korean Institute of Geology, Mining, and Minerals (KIGAM)

- Korean National University
- Seoul National University (Korea)
- Instituto del Mar del Peru (IMARPE)
- Oxford University (UK)
- Ocean Technology Foundation (USA)
- United States Geological Survey (USA)
- University of Hawaii (USA).

20 Signatures

Tom Campbell, Chairman Date: 30 June 2013

Plen Sport

Ken Shirley, Director Date: 30 June 2013